GIVES AVAIOURS OF THE PROPERTY OF THE PROPERTY

CITY OF SOMERVILLE

Commonwealth of Massachusetts 93 Highland Avenue Somerville, MA 02143 (617) 625-6600

BUSINESS LICENSE APPLICATION - Grant of Location

File #: 23-009606

License #: BL23-000066

Address: 24 MOUNT PLEASANT ST

Licensee: Dave Flewelling Comcast of Massachusetts/ New Hampshire, LLC

DBA Name: Comcast Cable Communications Management, LLC

Business Ownership Type: LLC

Legal Name of Entity: Comcast Cable Communications Management, LLC

Owners/Officers: Brian Roberts, Brian Roberts, Brian Roberts

License Information:

Grant of location issued to: Comcast Cable Communications Management, LLC

Describe the reason for the work, and the intended beneficiaries: Providing the Comcast

Service to number 28 Mt. Pleasant Street

Insert here the same detailed description of the work as appears in the attached Grant of Location Order: Mt. Pleasant Street: Starting at Utility Pole No. 3 excavating to place (1) 4 PVC Conduit 30 +/_ to provide service to number 28 Mt. Pleasant Street.

Approval Conditions:

Approved By:

Isabela Maia, Approved with Conditions

APPROVAL CONDITION IMM 2023-05-24: Concrete sidewalk to be restored in-kind after conduit installation.

APPROVAL CONDITION IMM 2023-05-24: Any work requiring the use of the street and/or sidewalk will require a Street/Sidewalk Occupancy Permit from the Engineering Department. Apply via Citizen Serve before conduit installation.

Malik Drayton, Approved with Conditions

APPROVAL CONDITION: MD20230530: Contractor shall take all necessary precautions to avoid damaging any tree or tree part with equipment.

APPROVAL CONDITION: MD20230530: All nearby street tree(s) shall be protected prior to and during all construction activities using TREE BOX or TREE WRAPS. TREE BOX shall be constructed from 2 in. x 4 in. lumber creating a box around the border of the tree pit with 2 in. x 4 in. lumber standing straight up at the corners and wrapped with orange snow fence. Detail attached. TREE WRAPS

(TREE TRUNK WRAPPING PROTECTION LUMBER) shall consist of 2 in. x 4 in. and 8 ft. height lumber wired together in close spacing with zip ties or 16 gauge galvanized steel wire to form a protective enclosure around tree trunks. Use burlap to separate the wood from the bark if necessary to prevent wood from scraping or bruising bark. Do not use staples or puncture the trunk in any way. APPROVAL CONDITION: MD20230530: Any tree roots less than two (2) inches in diameter that cannot be avoided during construction shall be carefully and cleanly cut with a clean pair of pruning shears or loppers. Roots are to be cut back flush with the edge of the trench. If any tree roots greater than two (2) inches in diameter are encountered, stop work immediately and contact the City Urban Forester. Any and all pruning of roots greater than 2 inches in diameter must be completed under the supervision of the City Urban Forester.

Jill Lathan, Approved Kimberly M. Wells, Approved



CITY OF SOMERVILLE, MASSACHUSETTS CITY CLERK'S OFFICE

KATJANA BALLANTYNE MAYOR

KIMBERLY M. WELLS CITY CLERK

May 30, 2023

NOTICE OF PUBLIC HEARING

You are hereby notified that the Somerville City Council will hold a Public Hearing on the following Petition. You are receiving this Notice because the Petitioner has reported that you own property that abuts the work that is being proposed. You and other members of the public are invited to attend and be heard at this Hearing.

This meeting of the City Council will also be conducted via remote participation, online in a webinar hosted on the Zoom platform.

You have three ways to be heard at this meeting:

- 1. To attend and be heard, enter the link exactly as it appears below into your internet browser any time before the meeting. You will then be asked to register for the meeting. After registering, you will receive an email with instructions to join the webinar when it starts.
- 2. You may also testify in person in the City Council Chamber, City Hall, 2nd Floor, 93 Highland Avenue, Somerville, MA 02143
- 3. If you are unable to attend but wish to be heard, you may send written comments by US mail to the City Clerk at the address below, or by email to cityclerk@somervillema.gov. Your comments must arrive no later than 12 Noon on the day of the Hearing, in order to be sure they are conveyed to the Council.

PETITION: Comcast seeks a Grant of Location to install 30 feet of conduit in Mount Pleasant Street, from Utility Pole 3 to a point of pickup at 24-28 Mount Pleasant Street.

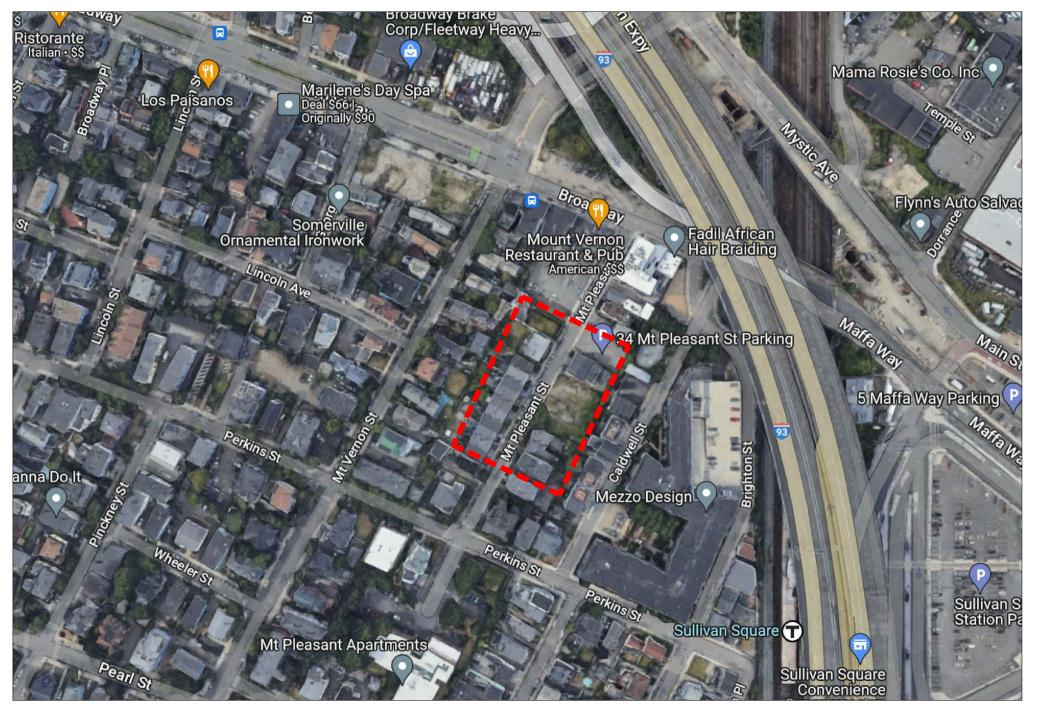
PLACE: https://us02web.zoom.us/j/85601870050 or City Council Chambers, City Hall, 2nd Floor, 93 Highland Avenue, Somerville, MA 02143

TIME: Thursday, June 8, 2023, at 7:00 PM.

PURPOSE: The work is necessary to provide or improve service to 24-28 Mount Pleasant Street.



PROPOSED CONDUIT INSTALLATION AT 28 MT PLEASANT ST SOMERVILLE, MA





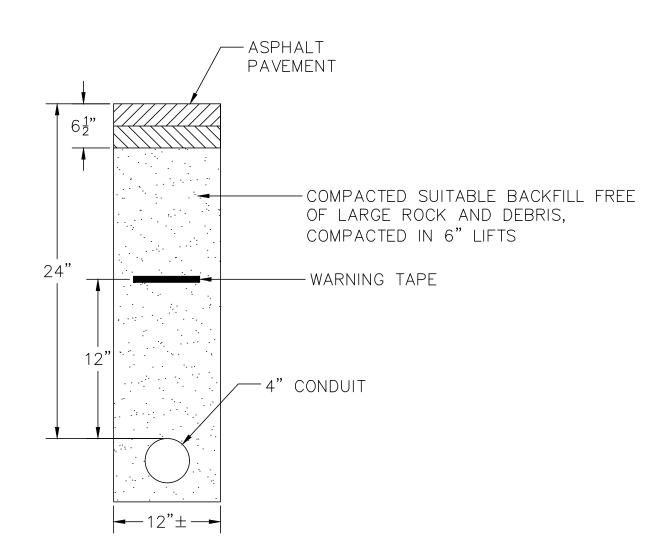


INDEX OF DRAWING

SHEET NO. DESCRIPTION
-- COVER SHEET
01 PROPOSED CONDUIT INSTALLATION

GENERAL NOTES

- 1. THE LOCATIONS OF EXISTING UNDERGROUND UTILITIES ARE SHOWN IN AN APPROXIMATE WAY ONLY AND HAVE NOT BEEN INDEPENDENTLY VERIFIED BY THE OWNER OR ITS REPRESENTATIVE. THE CONTRACTOR SHALL DETERMINE THE EXACT LOCATION OF ALL EXISTING UTILITIES BEFORE COMMENCING WORK, AND SHALL BE FULLY RESPONSIBLE FOR ANY AND ALL DAMAGES WHICH MIGHT BE OCCASIONED BY THE CONTRACTOR'S FAILURE TO EXACTLY LOCATE AND PRESERVE ANY AND ALL UNDERGROUND UTILITIES.
- 2. WHERE AN EXISTING UTILITY IS FOUND TO CONFLICT WITH THE PROPOSED WORK, THE LOCATION, ELEVATION AND SIZE OF THE UTILITY SHALL BE ACCURATELY DETERMINED WITHOUT DELAY BY THE CONTRACTOR, AND THE INFORMATION FURNISHED TO THE ENGINEER FOR RESOLUTION OF THE CONFLICT.
- 3. THE CONTRACTOR SHOULD MAINTAIN A SEPARATION OF 18 INCHES MIN. WHEN CROSSING EXISTING WATER FACILITIES.
- 4. THE CONTRACTOR SHALL MAKE ALL ARRANGEMENTS FOR THE ALTERATION AND ADJUSTMENT OF GAS, ELECTRIC, TELEPHONE AND ANY OTHER PRIVATE UTILITIES BY THE UTILITY COMPANY.
- 5. THE CONTRACTOR SHALL NOT DISTURB PUBLIC TREES AND SHRUBS.
- 6. AREAS OUTSIDE THE LIMITS OF PROPOSED WORK DISTURBED BY THE CONTRACTOR'S OPERATIONS SHALL BE RESTORED BY THE CONTRACTOR TO THEIR ORIGINAL CONDITION AT NO EXPENSE TO THE OWNER.
- 7. THE CONTRACTOR SHALL BE RESPONSIBLE FOR PLACING AND MAINTAINING TEMPORARY RESURFACING AND/OR PLATING FOR ALL EXCAVATIONS IN PAVED STREETS AND SIDEWALKS UNTIL PERMANENT RESURFACING IS COMPLETE.
- 8. JOINTS BETWEEN NEW BITUMINOUS CONCRETE ROADWAY PAVEMENT AND SAW CUT EXISTING PAVEMENT SHALL BE SEALED WITH BITUMEN AND BACK SANDED.
- 9. THE CONTRACTOR SHALL PROTECT AND SUPPORT ALL EXISTING UTILITY LINES THAT BECOME EXPOSED DUE TO EXCAVATION REQUIRED TO INSTALL THE PROPOSED CONDUIT.
- 10. THE CONTRACTOR SHALL REPLACE ALL DISTURBED TRAFFIC SIGNAL LOOP DETECTORS TO GOOD WORKING CONDITION AS REQUIRED BY THE LATEST STANDARDS OF THE MUNICIPAL TRAFFIC DEPARTMENT.
- 11. ALL EXISTING STATE. COUNTY. CITY. AND TOWN LOCATION LINES AND PRIVATE PROPERTY LINES HAVE BEEN ESTABLISHED FROM AVAILABLE INFORMATION AND THEIR EXACT LOCATION ARE NOT GUARANTEED.
- 12. THE CONTRACTOR SHALL REPLACE ALL PAVEMENT MARKINGS IN THEIR ENTIRETY THAT HAVE BEEN DAMAGED BY TRENCH EXCAVATION OR OPERATIONS OF THE CONTRACTOR WITH SIMILAR COLOR AND SIZE THERMOPLASTIC MARKINGS.

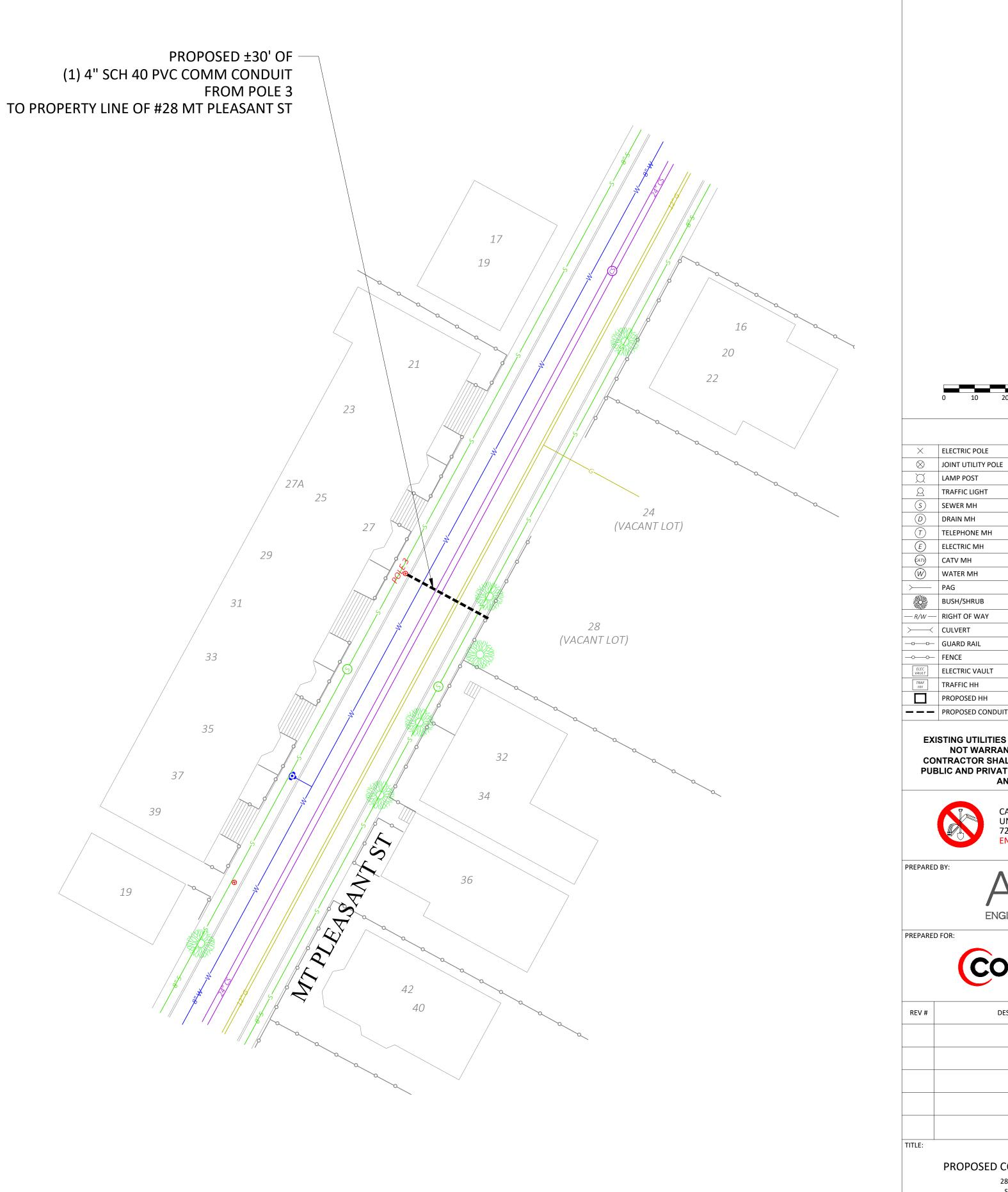


ROADWAY PATCH AND DUCT BANK INSTALLATION DETAIL

N.T.S.

TRENCH DETAIL NOTES:

- 1. 24" MAXIMUM FROM TOP OF CONDUIT TO SURFACE.
- 2. 12" FROM TOP OF CONDUIT TO METALLIC WARNING TAPE PLACED ABOVE.
- 3. REPAIR SIDEWALKS AND WALKWAYS WITH SAME MATERIALS AS EXISTING.







	LEGEND		
×	ELECTRIC POLE	0	STREET LIGHT
\otimes	JOINT UTILITY POLE	E	ELECTRIC HH
X	LAMP POST	T	TEL HH
2	TRAFFIC LIGHT	С	CATV HH
S	SEWER MH	\boxtimes	COMM PEDESTAL
D	DRAIN MH	IRR	IRRIGATION VALVI
T	TELEPHONE MH	wM	WATER METER
E	ELECTRIC MH	GM	GAS METER
CATU	CATV MH	SG	SEWER GATE
W	WATER MH	G	GAS GATE
>	PAG	WG	WATER GATE
	BUSH/SHRUB		HYDRANT
— R/W —	RIGHT OF WAY	MB	MAIL BOX
>	CULVERT	0	STONE BOUND
	GUARD RAIL	+	PARKING METER(S
	FENCE	0	STEEL POST

EXISTING UTILITIES SHOWN ARE APPROXIMATE AND NOT WARRANTED TO BE CORRECT. THE **CONTRACTOR SHALL VERIFY THE LOCATION OF ALL** PUBLIC AND PRIVATE UTILITIES PRIOR TO BEGINNING ANY EXCAVATION.



CALL BEFORE YOU DIG UNDERGROUND SERVICE ALERT 72 HOURS NOTICE REQUIRED. ENTER 1-888-DIG-SAFE

SIGN POLE

O UG CABLE MARKER

CATCH BASIN

↑ TRANSFORMER



REV#	DESCRIPTION	DATE
TITLE:		
	DDODOSED CONDILIT INSTALLAT	ION

PROPOSED CONDUIT INSTALLATION 28 MT PLEASANT ST SOMERVILLE, MA

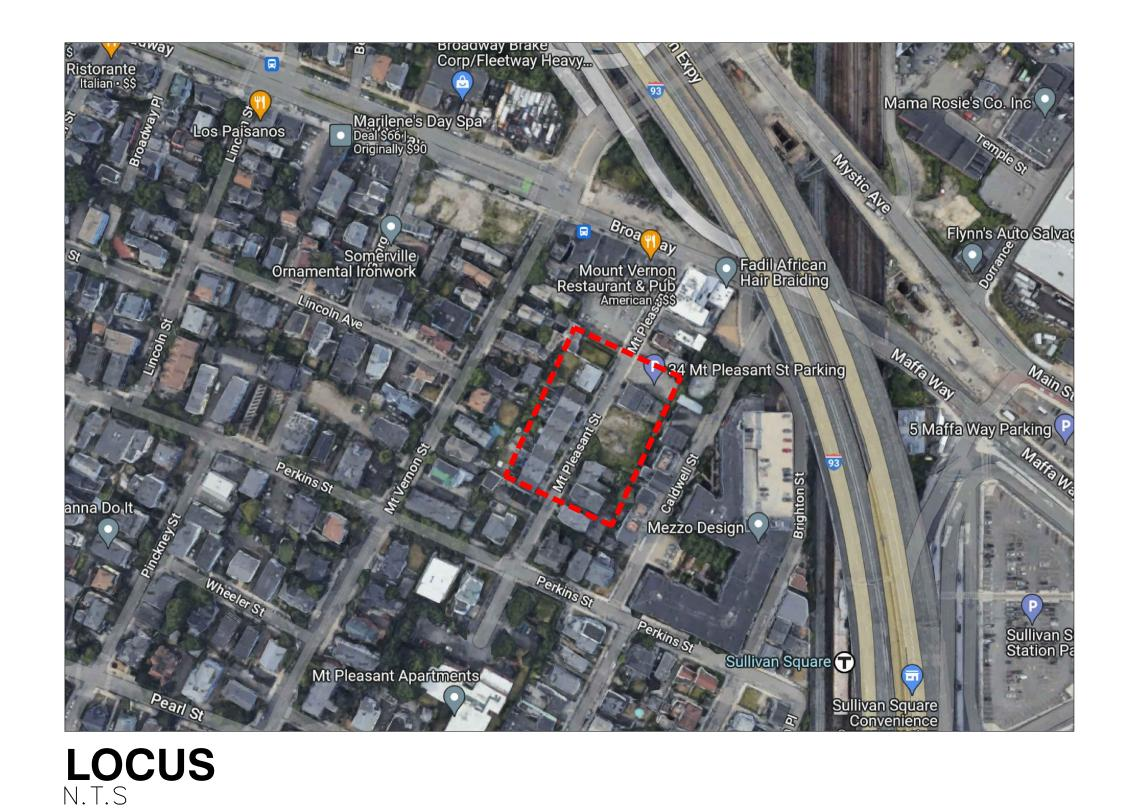
SHEET SIZE: D (36"X24")

SURVEYED BY: AXIS ENGINEERING PRINT NO: 1 OF 1 SCALE: 1" = 20' DRAWN BY: MB

DATE: 5/11/2023

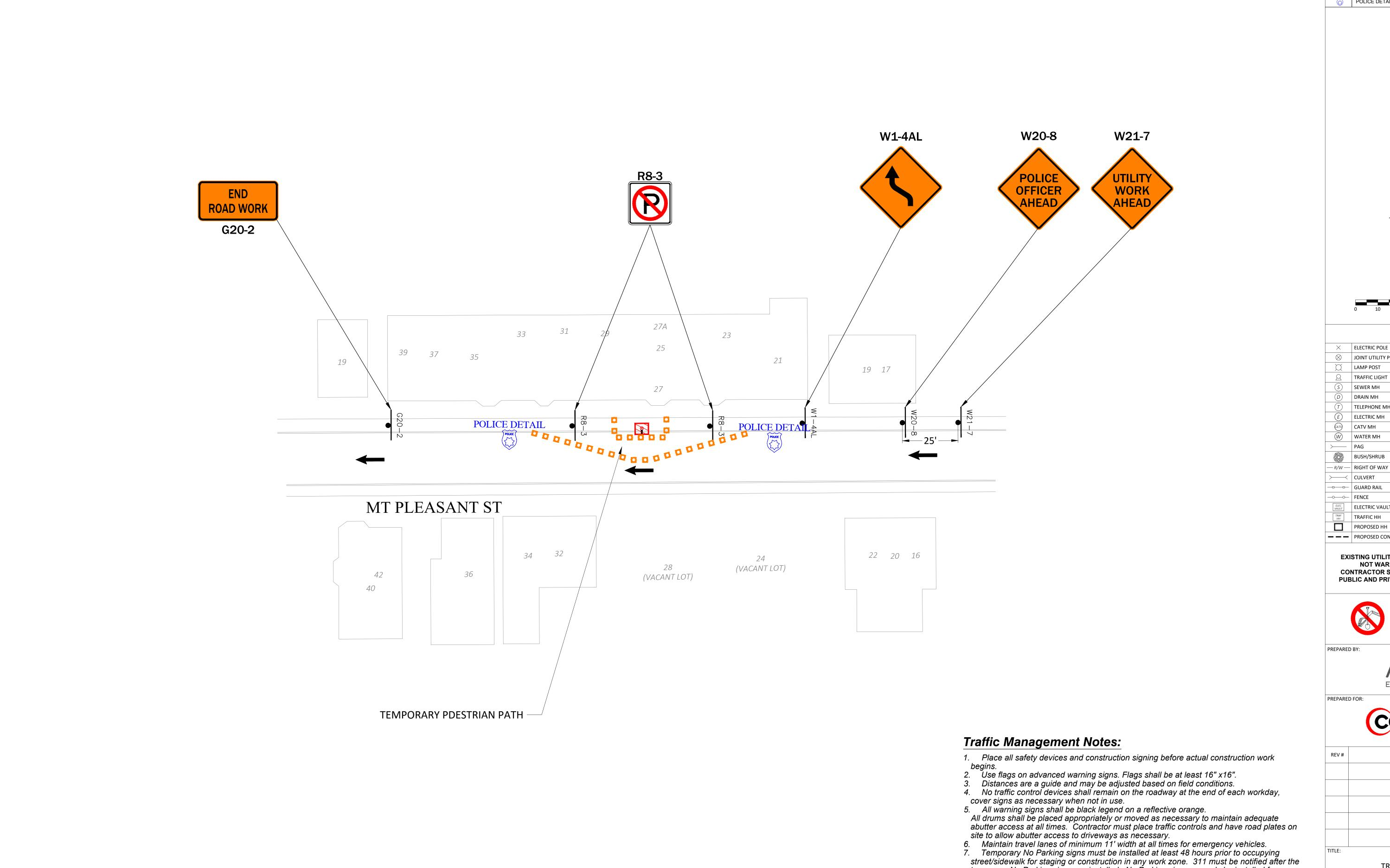


TRAFFIC MANAGEMENT PLAN AT 28 MT PLEASANT ST SOMERVILLE, MA

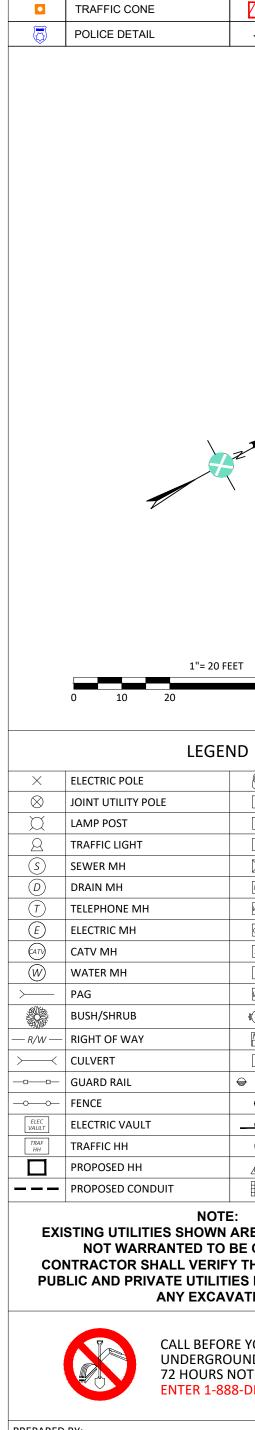


INDEX OF DRAWING





- Sile to allow abutter access to driveways as necessary.
 Maintain travel lanes of minimum 11' width at all times for emergency vehicles.
 Temporary No Parking signs must be installed at least 48 hours prior to occupying street/sidewalk for staging or construction in any work zone. 311 must be notified after the temporary No Parking signs are installed. No Parking signs can only be installed for a one week period. New temporary No Parking signs must be installed if work lasts longer than one week in any work zone.
- 8. Contractor must have a copy of an approved TMP at the job site at all times. All signage and traffic control devices must be installed as indicated on the TMP.



TRAFFIC CONTROL LEGEND

WORK AREA

STREET LIGHT

TEL HH

WM WATER METER

SEWER GATE

STONE BOUND

→ → PARKING METER(S)

O UG CABLE MARKER

CATCH BASIN

TRANSFORMER

O STEEL POST

____ SIGN POLE

GAS GATE

wg WATER GATE HYDRANT MB MAIL BOX

GM GAS METER

CATV HH

COMM PEDESTAL

IRRIGATION VALVE

ELECTRIC HH

___ UTILITY WORK SIGN

EXISTING UTILITIES SHOWN ARE APPROXIMATE AND NOT WARRANTED TO BE CORRECT. THE CONTRACTOR SHALL VERIFY THE LOCATION OF ALL PUBLIC AND PRIVATE UTILITIES PRIOR TO BEGINNING ANY EXCAVATION.

CALL BEFORE YOU DIG UNDERGROUND SERVICE ALERT 72 HOURS NOTICE REQUIRED. ENTER 1-888-DIG-SAFE



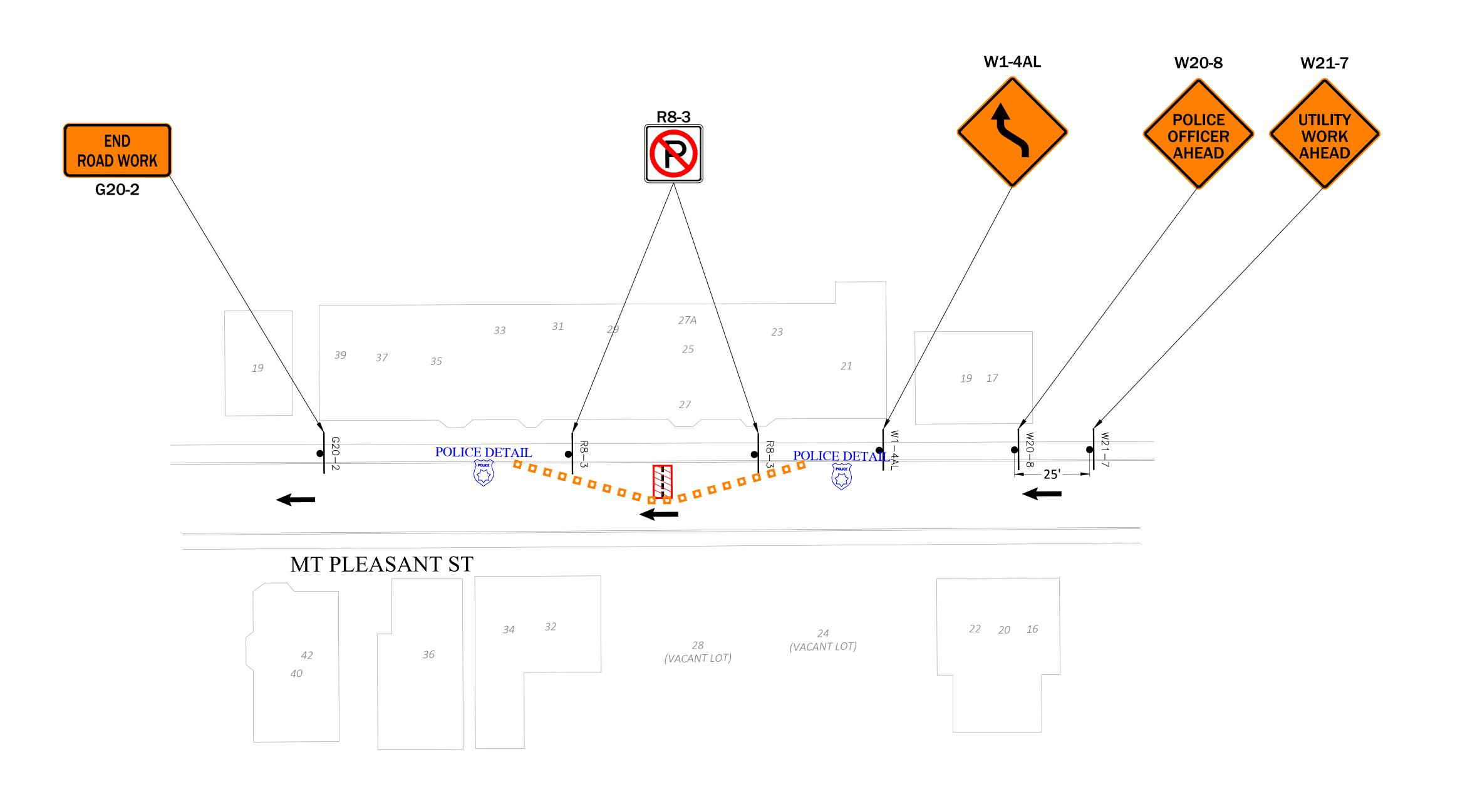


REV #	DESCRIPTION	DATE
TITLE:		
	TRAFFIC CONTROL 01	

28 MT PLEASANT ST SOMERVILLE, MA

SURVEYED BY: AXIS ENGINEERING PRINT NO: 1 OF 4 SCALE: 1" = 20' DRAWN BY: MB

SHEET SIZE: D (36"X24") DATE: 5/11/2023



Traffic Management Notes:

- 1. Place all safety devices and construction signing before actual construction work

- Degins.
 Use flags on advanced warning signs. Flags shall be at least 16" x16".
 Distances are a guide and may be adjusted based on field conditions.
 No traffic control devices shall remain on the roadway at the end of each workday, cover signs as necessary when not in use.
 All warning signs shall be black legend on a reflective orange.
 All drums shall be placed appropriately or moved as necessary to maintain adequate abutter access at all times. Contractor must place traffic controls and have road plates.

- All drums shall be placed appropriately or moved as necessary to maintain adequate abutter access at all times. Contractor must place traffic controls and have road plates on site to allow abutter access to driveways as necessary.
 6. Maintain travel lanes of minimum 11' width at all times for emergency vehicles.
 7. Temporary No Parking signs must be installed at least 48 hours prior to occupying street/sidewalk for staging or construction in any work zone. 311 must be notified after the temporary No Parking signs are installed. No Parking signs can only be installed for a one week period. New temporary No Parking signs must be installed if work lasts longer than one week in any work zone.
 8. Contractor must have a copy of an approved TMP at the job site at all times. All
- 8. Contractor must have a copy of an approved TMP at the job site at all times. All signage and traffic control devices must be installed as indicated on the TMP.

<u> </u>	TRAFFIC CONE	7777	WORK AREA
(POLICE DETAIL		UTILITY WORK SIG
	,		
	411, 20.5		
	1"= 20 F		
	1"= 20 F 0 10 20	EET 40	60
	0 10 20	40	60
	0 10 20 LEGE	40 ND	
	0 10 20 LEGE	40 ND	STREET LIGHT
	0 10 20 LEGE ELECTRIC POLE JOINT UTILITY POLE	40 ND	STREET LIGHT ELECTRIC HH
	LEGE ELECTRIC POLE JOINT UTILITY POLE LAMP POST	40 ND E	STREET LIGHT ELECTRIC HH TEL HH
	LEGE ELECTRIC POLE JOINT UTILITY POLE LAMP POST TRAFFIC LIGHT	40 ND E	STREET LIGHT ELECTRIC HH TEL HH CATV HH
	LEGE ELECTRIC POLE JOINT UTILITY POLE LAMP POST TRAFFIC LIGHT SEWER MH	40 ND E	STREET LIGHT ELECTRIC HH TEL HH CATV HH COMM PEDESTAL
	LEGE ELECTRIC POLE JOINT UTILITY POLE LAMP POST TRAFFIC LIGHT	40 ND E	STREET LIGHT ELECTRIC HH TEL HH CATV HH
	LEGE ELECTRIC POLE JOINT UTILITY POLE LAMP POST TRAFFIC LIGHT SEWER MH	40 ND E	STREET LIGHT ELECTRIC HH TEL HH CATV HH COMM PEDESTAL
	LEGE ELECTRIC POLE JOINT UTILITY POLE LAMP POST TRAFFIC LIGHT SEWER MH DRAIN MH	40 ND E T C IRR	STREET LIGHT ELECTRIC HH TEL HH CATV HH COMM PEDESTAL IRRIGATION VALVE
	LEGE ELECTRIC POLE JOINT UTILITY POLE LAMP POST TRAFFIC LIGHT SEWER MH DRAIN MH TELEPHONE MH	40 ND E T C IRR	STREET LIGHT ELECTRIC HH TEL HH CATV HH COMM PEDESTAL IRRIGATION VALVE WATER METER
	LEGE ELECTRIC POLE JOINT UTILITY POLE LAMP POST TRAFFIC LIGHT SEWER MH DRAIN MH TELEPHONE MH ELECTRIC MH	40 ND E T C IRR WM GM	STREET LIGHT ELECTRIC HH TEL HH CATV HH COMM PEDESTAL IRRIGATION VALVE WATER METER GAS METER
) ()))	LEGE ELECTRIC POLE JOINT UTILITY POLE LAMP POST TRAFFIC LIGHT SEWER MH DRAIN MH TELEPHONE MH ELECTRIC MH CATV MH	40 ND E T C IRR WM GM SG	STREET LIGHT ELECTRIC HH TEL HH CATV HH COMM PEDESTAL IRRIGATION VALVE WATER METER GAS METER SEWER GATE
	LEGE ELECTRIC POLE JOINT UTILITY POLE LAMP POST TRAFFIC LIGHT SEWER MH DRAIN MH TELEPHONE MH ELECTRIC MH CATV MH WATER MH	40 ND E T C IRR WM SG G	STREET LIGHT ELECTRIC HH TEL HH CATV HH COMM PEDESTAL IRRIGATION VALVE WATER METER GAS METER SEWER GATE GAS GATE
	LEGE ELECTRIC POLE JOINT UTILITY POLE LAMP POST TRAFFIC LIGHT SEWER MH DRAIN MH TELEPHONE MH ELECTRIC MH CATV MH WATER MH PAG	40 ND E T C IRR WM SG G G WG	STREET LIGHT ELECTRIC HH TEL HH CATV HH COMM PEDESTAL IRRIGATION VALVE WATER METER GAS METER SEWER GATE GAS GATE WATER GATE
	LEGE ELECTRIC POLE JOINT UTILITY POLE LAMP POST TRAFFIC LIGHT SEWER MH DRAIN MH TELEPHONE MH ELECTRIC MH CATV MH WATER MH PAG BUSH/SHRUB RIGHT OF WAY	40 VD E T C IRR WM GM SG G WG WG MB	STREET LIGHT ELECTRIC HH TEL HH CATV HH COMM PEDESTAL IRRIGATION VALVE WATER METER GAS METER SEWER GATE GAS GATE WATER GATE HYDRANT MAIL BOX
)))) 	LEGE ELECTRIC POLE JOINT UTILITY POLE LAMP POST TRAFFIC LIGHT SEWER MH DRAIN MH TELEPHONE MH ELECTRIC MH CATV MH WATER MH PAG BUSH/SHRUB RIGHT OF WAY CULVERT	40 VD E T C WM GM SG G WG WB MB	STREET LIGHT ELECTRIC HH TEL HH CATV HH COMM PEDESTAL IRRIGATION VALVE WATER METER GAS METER SEWER GATE GAS GATE WATER GATE HYDRANT MAIL BOX STONE BOUND
-	LEGE ELECTRIC POLE JOINT UTILITY POLE LAMP POST TRAFFIC LIGHT SEWER MH DRAIN MH TELEPHONE MH ELECTRIC MH CATV MH WATER MH PAG BUSH/SHRUB RIGHT OF WAY CULVERT GUARD RAIL	40 VD E T C IRR IRR IRR GM SG G WG WG WG WG WG WG WG WG	STREET LIGHT ELECTRIC HH TEL HH CATV HH COMM PEDESTAL IRRIGATION VALVE WATER METER GAS METER GAS GATE WATER GATE HYDRANT MAIL BOX STONE BOUND PARKING METER(S)
	LEGE ELECTRIC POLE JOINT UTILITY POLE LAMP POST TRAFFIC LIGHT SEWER MH DRAIN MH TELEPHONE MH ELECTRIC MH CATV MH WATER MH PAG BUSH/SHRUB RIGHT OF WAY CULVERT GUARD RAIL FENCE	40 ND E T C RR MM SG SG SG SG O O O O	STREET LIGHT ELECTRIC HH TEL HH CATV HH COMM PEDESTAL IRRIGATION VALVE WATER METER GAS METER SEWER GATE GAS GATE WATER GATE HYDRANT MAIL BOX STONE BOUND PARKING METER(S) STEEL POST
-	LEGE ELECTRIC POLE JOINT UTILITY POLE LAMP POST TRAFFIC LIGHT SEWER MH DRAIN MH TELEPHONE MH ELECTRIC MH CATV MH WATER MH PAG BUSH/SHRUB RIGHT OF WAY CULVERT GUARD RAIL FENCE ELECTRIC VAULT	40 ND E T C IRR WM SG GM SG G WG A O O	STREET LIGHT ELECTRIC HH TEL HH CATV HH COMM PEDESTAL IRRIGATION VALVE WATER METER GAS METER SEWER GATE GAS GATE WATER GATE HYDRANT MAIL BOX STONE BOUND PARKING METER(S) STEEL POST SIGN POLE
<u>.</u>	ELECTRIC POLE JOINT UTILITY POLE LAMP POST TRAFFIC LIGHT SEWER MH DRAIN MH TELEPHONE MH ELECTRIC MH CATV MH WATER MH PAG BUSH/SHRUB RIGHT OF WAY CULVERT GUARD RAIL FENCE ELECTRIC VAULT TRAFFIC HH	40 ND E T C WM SSG G WM SSG O O O	STREET LIGHT ELECTRIC HH TEL HH CATV HH COMM PEDESTAL IRRIGATION VALVE WATER METER GAS METER SEWER GATE GAS GATE WATER GATE HYDRANT MAIL BOX STONE BOUND PARKING METER(S) STEEL POST SIGN POLE UG CABLE MARKER
	LEGE ELECTRIC POLE JOINT UTILITY POLE LAMP POST TRAFFIC LIGHT SEWER MH DRAIN MH TELEPHONE MH ELECTRIC MH CATV MH WATER MH PAG BUSH/SHRUB RIGHT OF WAY CULVERT GUARD RAIL FENCE ELECTRIC VAULT	40 ND E T C IRR WM SG GM SG G WG A O O	STREET LIGHT ELECTRIC HH TEL HH CATV HH COMM PEDESTAL IRRIGATION VALVE WATER METER GAS METER SEWER GATE GAS GATE WATER GATE HYDRANT MAIL BOX STONE BOUND PARKING METER(S) STEEL POST SIGN POLE

TRAFFIC CONTROL LEGEND

UTILITY WORK SIGN



CALL BEFORE YOU DIG UNDERGROUND SERVICE ALERT 72 HOURS NOTICE REQUIRED. ENTER 1-888-DIG-SAFE

PREPARED BY:



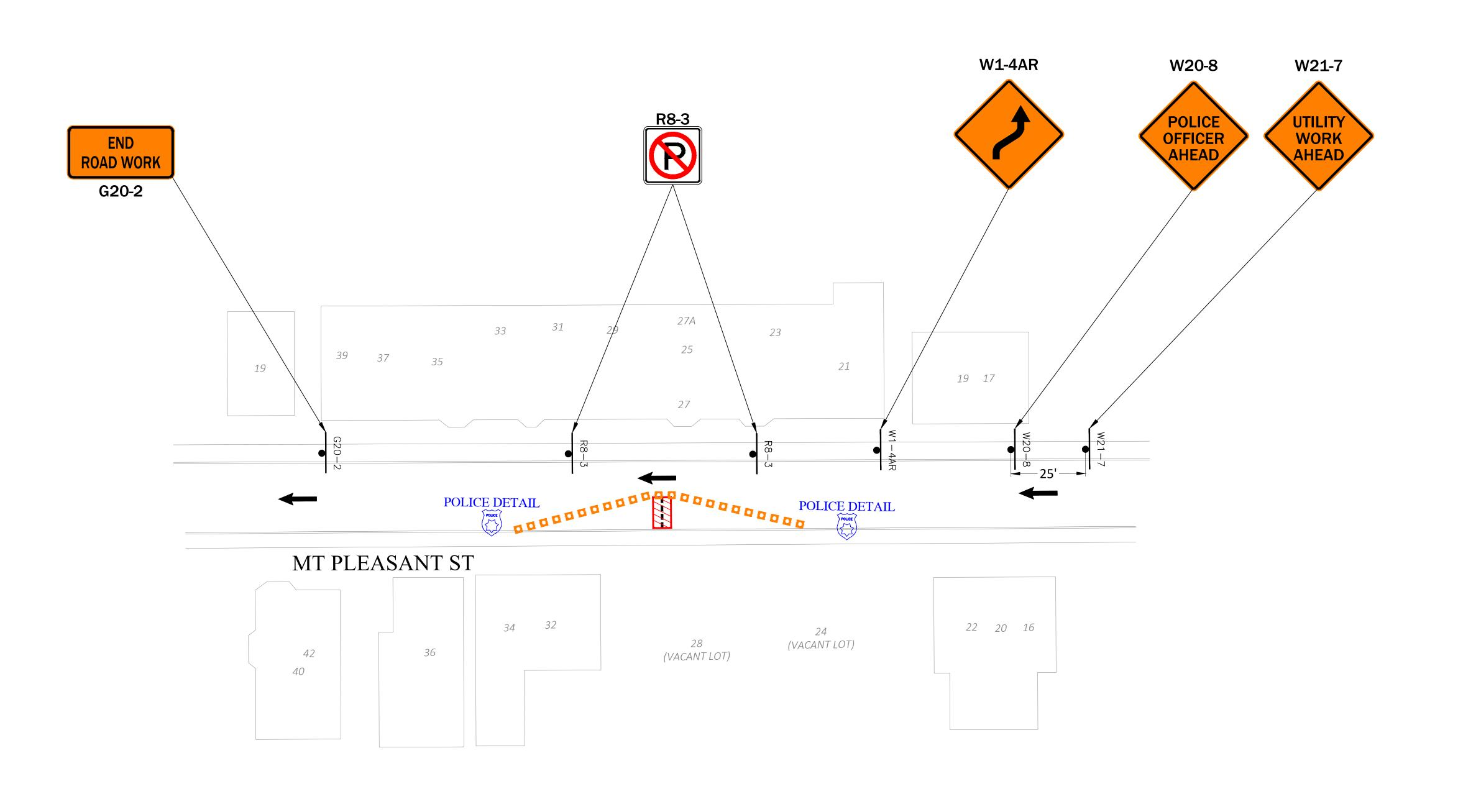
PREPARED FOR: (comcast

REV #	DESCRIPTION	DATE
TITLE:		
	TRAFFIC CONTROL 02	

28 MT PLEASANT ST SOMERVILLE, MA

SCALE: 1" = 20' DRAWN BY: MB SHEET SIZE: D (36"X24") DATE: 5/11/2023


SURVEYED BY: AXIS ENGINEERING PRINT NO: 2 OF 4



Traffic Management Notes:

- 1. Place all safety devices and construction signing before actual construction work

- Use flags on advanced warning signs. Flags shall be at least 16" x16".
 Distances are a guide and may be adjusted based on field conditions.
 No traffic control devices shall remain on the roadway at the end of each workday, cover signs as necessary when not in use.
 All warning signs shall be black legend on a reflective orange.
 All drums shall be placed appropriately or moved as necessary to maintain adequate abutter access at all times. Contractor must place traffic controls and have road plates on site to allow abutter access to driveways as necessary.
 Maintain travel lanes of minimum 11' width at all times for emergency vehicles.
 Temporary No Parking signs must be installed at least 48 hours prior to occupying street/sidewalk for staging or construction in any work zone. 311 must be notified after the temporary No Parking signs are installed. No Parking signs can only be installed for a one week period. New temporary No Parking signs must be installed if work lasts longer than one week in any work zone.
 Contractor must have a copy of an approved TMP at the job site at all times. All
- 8. Contractor must have a copy of an approved TMP at the job site at all times. All signage and traffic control devices must be installed as indicated on the TMP.



TRAFFIC CONTROL LEGEND

TRAFFIC CONE POLICE DETAIL WORK AREA

-- UTILITY WORK SIGN

LEGEND

ELECTRIC POLE	0	STREET LIGHT
JOINT UTILITY POLE	E	ELECTRIC HH
LAMP POST	T	TEL HH
TRAFFIC LIGHT	С	CATV HH
SEWER MH	\boxtimes	COMM PEDESTAL
DRAIN MH	IRR	IRRIGATION VALVE
TELEPHONE MH	WM	WATER METER
ELECTRIC MH	GM	GAS METER
CATV MH	SG	SEWER GATE
WATER MH	G	GAS GATE
PAG	WG	WATER GATE
BUSH/SHRUB		HYDRANT
RIGHT OF WAY	MB	MAIL BOX
CULVERT	0	STONE BOUND
GUARD RAIL	→ →	PARKING METER(S)
FENCE	0	STEEL POST
ELECTRIC VAULT	4	SIGN POLE
TRAFFIC HH	0	UG CABLE MARKER
PROPOSED HH	A	TRANSFORMER
PROPOSED CONDUIT		CATCH BASIN
	LAMP POST TRAFFIC LIGHT SEWER MH DRAIN MH TELEPHONE MH ELECTRIC MH CATV MH WATER MH PAG BUSH/SHRUB RIGHT OF WAY CULVERT GUARD RAIL FENCE ELECTRIC VAULT TRAFFIC HH PROPOSED HH	LAMP POST TRAFFIC LIGHT SEWER MH DRAIN MH TELEPHONE MH ELECTRIC MH CATV MH WATER MH PAG BUSH/SHRUB RIGHT OF WAY CULVERT GUARD RAIL FENCE O ELECTRIC VAULT TRAFFIC HH PROPOSED HH

EXISTING UTILITIES SHOWN ARE APPROXIMATE AND NOT WARRANTED TO BE CORRECT. THE

CONTRACTOR SHALL VERIFY THE LOCATION OF ALL PUBLIC AND PRIVATE UTILITIES PRIOR TO BEGINNING ANY EXCAVATION.



CALL BEFORE YOU DIG UNDERGROUND SERVICE ALERT 72 HOURS NOTICE REQUIRED. ENTER 1-888-DIG-SAFE

PREPARED BY:

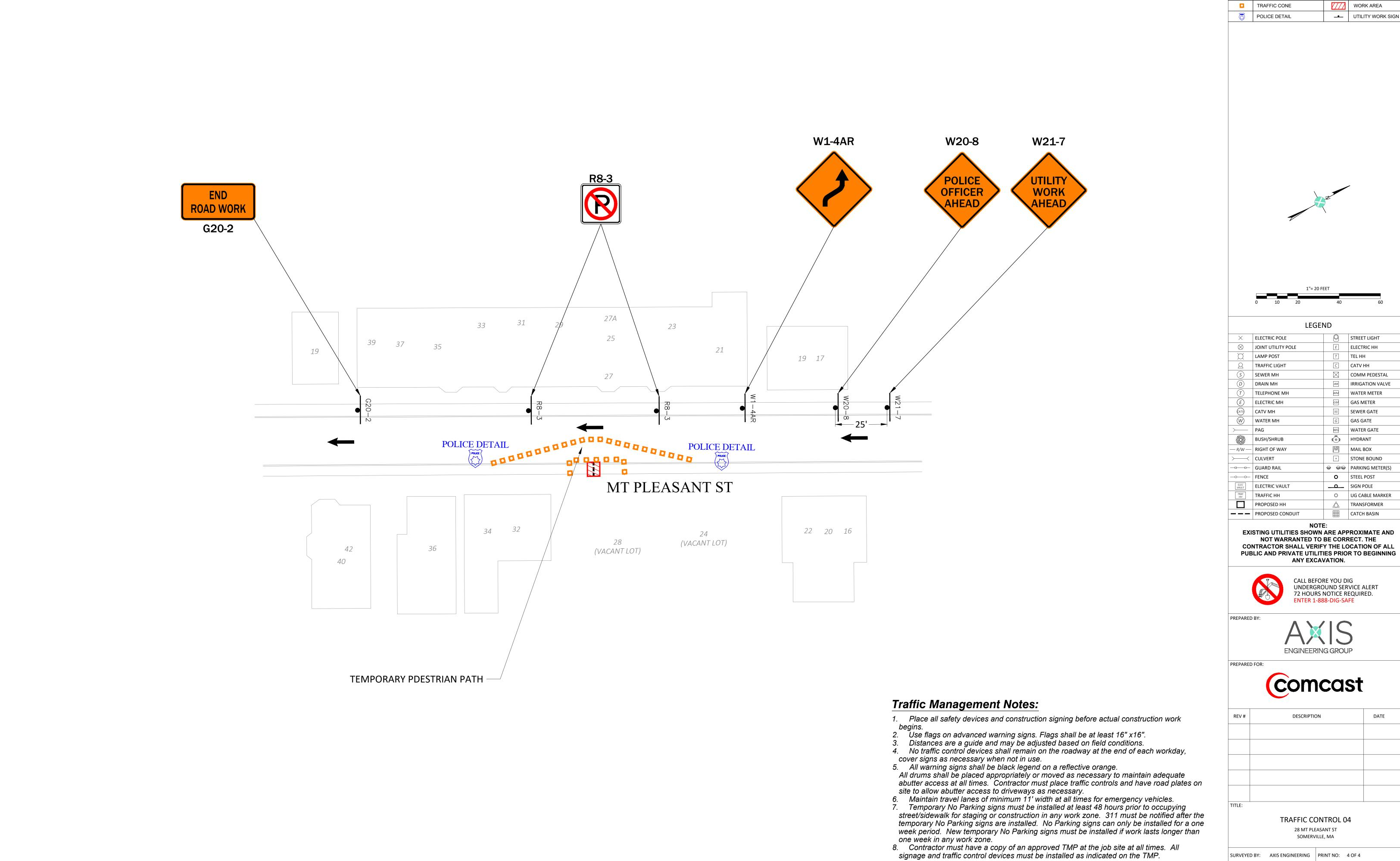




REV	# DESCRIPTION	DATE
TITLE		
	TRAFFIC CONTROL 03	

28 MT PLEASANT ST SOMERVILLE, MA

SURVEYED BY: AXIS ENGINEERING PRINT NO: 3 OF 4 SCALE: 1" = 20' DRAWN BY: MB DATE: 5/11/2023 SHEET SIZE: D (36"X24")



STREET LIGHT ELECTRIC HH TEL HH

TRAFFIC CONTROL LEGEND

TRAFFIC CONE

CATV HH COMM PEDESTAL IRRIGATION VALVE WM WATER METER GAS METER SEWER GATE GAS GATE WG WATER GATE HYDRANT MB MAIL BOX STONE BOUND → → PARKING METER(S) O STEEL POST ____ SIGN POLE O UG CABLE MARKER TRANSFORMER EATCH BASIN

EXISTING UTILITIES SHOWN ARE APPROXIMATE AND NOT WARRANTED TO BE CORRECT. THE CONTRACTOR SHALL VERIFY THE LOCATION OF ALL PUBLIC AND PRIVATE UTILITIES PRIOR TO BEGINNING ANY EXCAVATION.



REV #	DESCRIPTION	DATE
TITLE:		
	TRAFFIC CONTROL ()4
	20 NAT DI FACANT CT	

SCALE: 1" = 20' DRAWN BY: MB SHEET SIZE: D (36"X24") DATE: 5/11/2023

Abutting Properties for 24 MOUNT PLEASANT ST SOMERVILLE, MA 103/ D/ 9/ / (50 Feet)

Location: 103/ D/ 8/ / 20 MOUNT PLEASANT ST Owner: M HENRY REALTY LLC 14 BROADWAY SOMERVILLE, MA 02145

Location: 103/ C/ 8/ / 25 MOUNT PLEASANT ST Owner: MOOS DEVON & JESSE A 25 MOUNT PLEASANT ST SOMERVILLE, MA 02145

Location: 103/ C/ 5/ 17/ 17 MOUNT PLEASANT ST Owner: LAI WEI FAN LAI SU JEN 3 ROSEWOOD LANE NATICK, MA 01760 Location: 103/ C/ 6/ / 21 MOUNT PLEASANT ST Owner: COFFEY KATHLEEN M FOR LIFE COFFEY MARGARET M 21 MOUNT PLEASANT ST UNIT 2 SOMERVILLE, MA 02145

Location: 103/ D/ 9/ / 24 MOUNT PLEASANT ST Owner: 24-28 MT PLEASANT STREET LLC 35 BULLARD LANE MILLIS, MA 02054

Location: 103/ C/ 5/ 19/ 19 MOUNT PLEASANT ST Owner: WILLIAMS ROBERT P WILLIAMS VERDIE D & PAUL R 11 FERNWAY LYNNFIELD, MA 01940 Location: 103/ C/ 7/ / 23 MOUNT PLEASANT ST Owner: WANG MONICA 23 MOUNT PLEASANT ST SOMERVILLE, MA 02145

Location: 103/ D/ 10/ / 28 MOUNT PLEASANT ST Owner: 24-28 MT PLEASANT STREET LLC 35 BULLARD LANE MILLIS, MA 02054