

CITY OF SOMERVILLE

Commonwealth of Massachusetts 93 Highland Avenue Somerville, MA 02143 (617) 625-6600

BUSINESS LICENSE APPLICATION - Grant of Location

File #: 22-017434

License #: BL22-000113

Address: 26 HAWTHORNE ST

Licensee: Dave Flewelling Comcast of Massachusetts/ New Hampshire, LLC

DBA Name: Comcast Cable Communications Management, LLC

Business Ownership Type: LLC

Legal Name of Entity: Comcast Cable Communications Management, LLC

Owners/Officers: Brian Roberts, Brian Roberts, Brian Roberts

License Information:

Grant of location issued to: Comcast Cable Communications Management, LLC

Describe the reason for the work, and the intended beneficiaries: Providing Comcast service to

number 26 Hawthorne Street

Insert here the same detailed description of the work as appears in the attached Grant of Location Order: Hawthorne Street: Starting at Utility Pole No. 391/3 excavating to place (1) 4" PVC Conduit 35'+/_ to provide service to number 26 Hawthorne Street.

Approval Conditions:

Approved By:

Isabela Maia, Approved

Malik Drayton, Approved with Conditions

APPROVAL CONDITION: MD20220922: Contractor shall take all necessary precautions to avoid damaging any tree or tree part with equipment.

APPROVAL CONDITION: MD20220922: All nearby street tree(s) shall be protected prior to and during all construction activities using TREE BOX or TREE WRAPS. TREE BOX shall be constructed from 2 in. x 4 in. lumber creating a box around the border of the tree pit with 2 in. x 4 in. lumber standing straight up at the corners and wrapped with orange snow fence. Detail attached. TREE WRAPS (TREE TRUNK WRAPPING PROTECTION LUMBER) shall consist of 2 in. x 4 in. and 8 ft. height lumber wired together in close spacing with zip ties or 16 gauge galvanized steel wire to form a protective enclosure around tree trunks. Use burlap to separate the wood from the bark if necessary to prevent wood from scraping or bruising bark. Do not use staples or puncture the trunk in any way.

APPROVAL CONDITION: MD20220922: Any tree roots less than two (2) inches in diameter that cannot be avoided during construction shall be carefully and cleanly cut with a clean pair of pruning shears or loppers. Roots are to be cut back flush with the edge of the trench. If any tree roots greater than two (2) inches in diameter are encountered, stop work immediately and contact the City Urban Forester. Any and all pruning of roots greater than 2 inches in diameter must be completed under the supervision of the City Urban Forester.

Eric Weisman, Approved Kimberly M. Wells, Approved



CITY OF SOMERVILLE, MASSACHUSETTS CITY CLERK'S OFFICE

KATJANA BALLANTYNE MAYOR

KIMBERLY M. WELLS CITY CLERK

October 4, 2022

NOTICE OF PUBLIC HEARING

You are hereby notified that the Somerville City Council will hold a Public Hearing on the following Petition. You are receiving this Notice because the Petitioner has reported that you own property that abuts the work that is being proposed. You and other members of the public are invited to attend and be heard at this Hearing.

This meeting of the City Council will also be conducted via remote participation, online in a webinar hosted on the GoToWebinar platform.

You have three ways to be heard at this meeting:

- 1. To attend and be heard, enter the link exactly as it appears below into your internet browser any time before the meeting. You will then be asked to register for the meeting. After registering, you will receive an email with instructions to join the webinar when it starts.
- 2. You may also testify in person in the City Council Chamber, City Hall, 2nd Floor, 93 Highland Avenue, Somerville, MA 02143
- 3. If you are unable to attend but wish to be heard, you may send written comments by US mail to the City Clerk at the address below, or by email to cityclerk@somervillema.gov. Your comments must arrive no later than 12 Noon on the day of the Hearing, in order to be sure they are conveyed to the Council.

PETITION: Comcast seeks a Grant of Location to install 35 feet of conduit in Hawthorne Street, from Utility Pole 391/3 to a point of pickup at 26 Hawthorne Street.

PLACE: https://attendee.gotowebinar.com/register/411075224558716173 or City Council Chambers, City Hall, 2nd Floor, 93 Highland Avenue, Somerville, MA 02143

TIME: Thursday, October 13, 2022, at 7:00 PM

PURPOSE: The work is necessary to provide or improve service to 26 Hawthorne Street.



PROPOSED CONDUIT INSTALLATION AT 26 HAWTHORNE ST SOMERVILLE, MA



LOCUS N.T.S

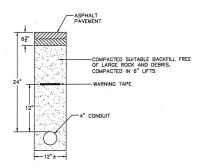


INDEX OF DRAWING

SHEET NO.	DESCRIPTION
-	COVER SHEET
01	PROPOSED CONDUIT INSTALLATION

GENERAL NOTES

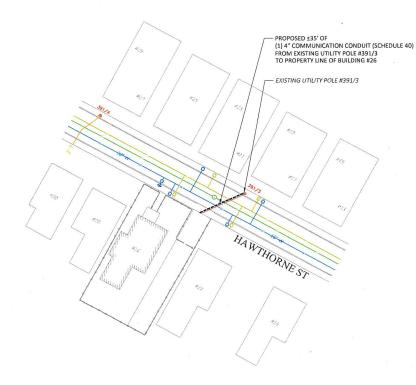
- 1. THE LOCATIONS OF EXISTING UNDERGROUND UTILITIES ARE SHOWN IN AN APPROXIMATE WAY ONLY AND HAVE NOT BEEN INDEPENDENTLY VERIFIED BY THE OWNER OR ITS REPRESENTATIVE. THE CONTRACTOR SHALL DETERMINE THE EXACT LOCATION OF ALL EXISTING UTILITIES BEFORE COMMENCING WORK, AND SHALL BE FULLY RESPONSIBLE FOR ANY AND ALL DAMAGES WHICH MIGHT BE OCCASIONED BY THE CONTRACTOR'S FAILURE TO EXACTLY LOCATE AND PRESERVE ANY AND ALL UNDERGROUND UTILITIES.
- 2. WHERE AN EXISTING UTILITY IS FOUND TO CONFLICT WITH THE PROPOSED WORK, THE LOCATION, ELEVATION AND SIZE OF THE UTILITY SHALL BE ACCURATELY DETERMINED WITHOUT DELAY BY THE CONTRACTOR, AND THE INFORMATION FURNISHED TO THE ENGINEER FOR RESOLUTION OF
- 3, THE CONTRACTOR SHOULD MAINTAIN A SEPARATION OF 18 INCHES MIN. WHEN CROSSING EXISTING WATER FACILITIES.
- 4. THE CONTRACTOR SHALL MAKE ALL ARRANGEMENTS FOR THE ALTERATION AND ADJUSTMENT OF GAS, ELECTRIC, TELEPHONE AND ANY OTHER PRIVATE UTILITIES BY THE UTILITY COMPANY.
- 5. THE CONTRACTOR SHALL NOT DISTURB PUBLIC TREES AND SHRUBS.
- 6. AREAS OUTSIDE THE LIMITS OF PROPOSED WORK DISTURBED BY THE CONTRACTOR'S OPERATIONS SHALL BE RESTORED BY THE CONTRACTOR TO THEIR ORIGINAL CONDITION AT NO EXPENSE TO THE OWNER.
- 7. THE CONTRACTOR SHALL BE RESPONSIBLE FOR PLACING AND MAINTAINING TEMPORARY RESURFACING AND/OR PLATING FOR ALL EXCAVATIONS IN PAVED STREETS AND SIDEWALKS UNTIL PERMANENT RESURFACING IS COMPLETE.
- 8. JOINTS BETWEEN NEW BITUMINOUS CONCRETE ROADWAY PAVEMENT AND SAW CUT EXISTING PAVEMENT SHALL BE SEALED WITH BITUMEN AND BACK SANDED.
- 9. THE CONTRACTOR SHALL PROTECT AND SUPPORT ALL EXISTING UTILITY LINES THAT BECOME EXPOSED DUE TO
- 10. THE CONTRACTOR SHALL REPLACE ALL DISTURBED TRAFFIC SIGNAL LOOP DETECTORS TO GOOD WORKING CONDITION AS REQUIRED BY THE LATEST STANDARDS OF THE MUNICIPAL TRAFFIC DEPARTMENT.
- 11. ALL EXISTING STATE, COUNTY, CITY, AND TOWN LOCATION LINES AND PRIVATE PROPERTY LINES HAVE BEEN ESTABLISHED FROM AVAILABLE INFORMATION AND THEIR EXACT LOCATION ARE NOT GUARANTEED.
- 12. THE CONTRACTOR SHALL REPLACE ALL PAVEMENT MARKINGS IN THEIR ENTIRETY THAT HAVE BEEN DAMAGED BY TRENCH EXCAVATION OR OPERATIONS OF THE CONTRACTOR WITH SIMILAR COLOR AND SIZE THERMOPLASTIC
- * ITEM SHOWN ON UTILITY RECORDS,
- BUT NOT FOUND IN FIELD.
- ~ ITEM FOUND IN FIELD,




ROADWAY PATCH AND DUCT BANK

TRENCH DETAIL NOTES:

- 1. 24" MAXIMUM FROM TOP OF CONDUIT TO SURFACE.
- 2. 12" FROM TOP OF CONDUIT TO METALLIC
 WARNING TAPE PLACED ABOVE.
 3. REPAIR SIDEWALKS AND WALKWAYS WITH SAME
 - MATERIALS AS EXISTING.





LEGEND							
×	ELECTRIC POLE	1.8	STREET LIGHT				
8	JOINT UTILITY POLE	•	ELECTRIC HH				
n	LAMP POST		TELHH				
8	TRAFFIC LIGHT	6	CATV HH				
0	SEWERMH	- ⊠	COMM PLDESTAL				
0	DRAIN MH	₽	IRRIGATION VALVE				
0	TELEPHONE MH	E3	WATER METER				
•	ELECTRIC MH	-	GAS METER				
0	CATV MH	-	SEWER GATE				
(0)	WATER MH	6	GAS GATE				
-	PAG	E3	WATER GATE				
49	BUSH/SHRUB	0	HIDRANT				
-ww-	RIGHT OF WAY	B	MAIL BOX				
\rightarrow	CULVERT		STONE BOUND				
-0-0-	GUARD RAIL	0 00	PARKING METER(S)				
	FENCE	0	STEEL POST				
15.	ELECTRIC VAULT		SIGN POLE				
77	TRAFFIC HH	O	UG CABLE MARKER				
	PROPOSED HH	Δ	TRANSFORMER				
	PROPOSED CONDUIT		CATCH BASIN				

NOTE:
EXISTING UTILITIES SHOWN ARE APPROXIMATE AND
NOT WARRANTED TO BE CORRECT, THE
CONTRACTOR SHALL VERIFY THE LOCATION OF ALL
PUBLIC AND PRIVATE UTILITIES PRIOR TO BEGINNING
ANY EXCAVATION



comcast

REVI	DESCRIPTION	DAIL
1	REVISE PROP PATH & ADD ELEC UTILS	9/16/2
-		
ITLE:		

SURVEYED BY: AXIS ENGINEERING	PRINT NO: 1 OF 1
DRAWN BY: St.	SCALE: 1" = 20"
DATE: 9/14/2022	AS-BUILT:

Location: 25/ C/ 16/ / 15 HAWTHORNE ST Owner: SCHROEDER JESSICA L 333 RICCIUTI DRIVE NO.1622 QUINCY, MA 02169

Location: 25/ D/ 13/ / 22 HAWTHORNE ST Owner: GROTH II PHILIP H & EISENHOWER ABBEY S 22 HAWTHORNE ST SOMERVILLE, MA 02144

Location: 25/ D/ 11/ 28/ 28-30 HAWTHORNE ST #28 Owner: BAKHSHI FARNAZ R & SWEDISH STEVEN W 28-30 HAWTHORNE ST 28 SOMERVILLE, MA 02144 Location: 25/ C/ 18/ / 23 HAWTHORNE ST Owner: MCMANUS ROBERT J 23 HAWTHORNE ST SOMERVILLE, MA 02144

Location: 25/ C/ 17/ 17/ 17 HAWTHORNE ST Owner: OWEN III MARVIN L S/O BALSKUS INGRID 17 HAWTHORNE ST SOMERVILLE, MA 02144

Location: 25/ D/ 11/ 30/ 28-30 HAWTHORNE ST #30 Owner: KAVALCHUK VIKTORYIA 28-30 HAWTHORNE ST 30 SOMERVILLE, MA 02144 Location: 25/ D/ 12/ / 26 HAWTHORNE ST Owner: MATTHEWS THOMAS W 26 HAWTHORNE ST SOMERVILLE, MA 02144

Location: 25/ C/ 17/ 19/ 19 HAWTHORNE ST Owner: ISAACSON DEBRA E 19 HAWTHORNE ST SOMERVILLE, MA 02144